

Education and Culture Lifelong learning programme COMENIUS



YILDIRIM BEYAZIT ANADOLU LİSESİ

Okulumuz Romanya, Portekiz, Yunanistan, Fransa, Hırvatistan ortaklığı ile 2012 - 2014 yılları arasında "W.A.T.E.R." adlı Comenius çok taraflı projeyi yürütecektir.



Bu proje T.C. Avrupa Birliği Bakanlığı, AB Eğitim ve Gençlik Programları Merkezi Başkanlığınca Ulusal Ajans yürütülen Hayat Boyu Öğrenme ve Gençlik Programları kapsamında ve Avrupa Komisyonu'ndan sağlanı hibe ile gerçekleştirilmiştir.



THE GREAT LEADER

Mustafa Kemal ATATURK







BURSA




Region:Marmara Region Area:10,891 km (4,2 sq mi) Altitude:155 m (509 ft) Population:2.652.126







BURSA







Bursa was founded by the king of Bityhnia 1.Prusias between 232-192 BC. It is named "prusa" and changed into " bursa" over the years.



CONQUEST of BURSA(6 APRIL 1326)

It was the first capital of Ottoman State. It was conquered by Orhan Bey and established between 1414-1419.

Bursa is the 4th biggest town in population. It is located in the southern of Marmara.

Cable Car

You can live four seasons together in Bursa.

Green Bursa is white note


BURSA's CITY WALLS

Bursa is located between the walls of Saltanat.

The GRAND MOSQUE




ULUCAM



The Mosques's mihrap has magnificent decoration with İznik tiles. Ulucami is an example of Islamic Architecture. These mosques can be seen in each city and muslims pray every friday in it.






It was built between 1396-1400 by the first of Sultan Bayezid.

YEŞİL MOSQUE





The mosques is located in "Yeşil" which was taken its name from strong green colours in its minarets.


ARMORY CLOCK TOWER

The tower is 65 meters long with 6 storey.

VIEW TOPHANE



Carsil of the bridge



View Carsil of Bridge

SILK HAN



Han, silk has been used by traders.

'Koza Han' PAST AND PRESENT, OTTOMAN MONUMENTS



BRASS HAN



Eating and drinking areas and book sales are mainly in the upper floor.

TURKIYE BAZAAR



Uludağ is Turkiye's largest mountain with the height of 2543 m.



Uludağ is an important center of winter ski sports.

1 1

GEMLİK

Gemlik is one of the beautiful seas in Bursa. Also, it is a district of Bursa. So, it has a crowded population.

MUDANYA

and the second second



LAKE WITH SILVERFISH: ULUABAT

There are 21 species of fish in the lake

Living in the village of Ottoman CUMALIKIZIK



Cumalızık is a touristic place in Bursa. Everytime, tourists visit here.



Cumalıkızık is famous for its houses The Houses are in Ottoman Architecture



INKAYA SYCAMORE



İZNİK LAKE is MARMARA REGION'S BIGGEST LAKE

COLORFUL SECRET of THE SOIL: GLAZED TILE ART



Iznik Ceramic making has an important place in Bursa. Ottoman beautiful porcelains, vases, cups, jugs, tables produced.

WOMEN'S FISHING VILLAGE: APOLLOIN

000



SUUÇTU WATERFALL



MEHTER BAND





Mehter Ottoman Marching Band, the oldest military band in the world.



A Shadow That Lived Six Centuries Karagöz hacivat



Karagöz and Hacivat has an important place in Turkish Culture. Karagöz and Hacivat is a shadow game.



Game Screen

Performance Without Music:Sword-Shield

Became the world champion 3. times in 2012

BOTANIC PARK

A natural phenomenon



BURSA ZOO











Bursaspor football club was founded in 1963 in Bursa.



The most famous food chestnut sugar Bursa.

Bursa's famous İskender Kebab



İNEGÖL MEATBALL



FAMOUS 'KEMALPAŞA' DESSERT





COMPLIMENTS. **Prepared** AYBÜKE KUMAŞ